13 Jul 2021, WGIA18



Estimation of GHG emission/absorption using satellite data in Mongolia

Masataka Watanabe, Akihiro Oba, Zamba Batjargal and Gomboluudev Purevjav Chuo University (Japan), Ministry of Environment and Tourism(Mongolia), IRIMHE(Mongolia)

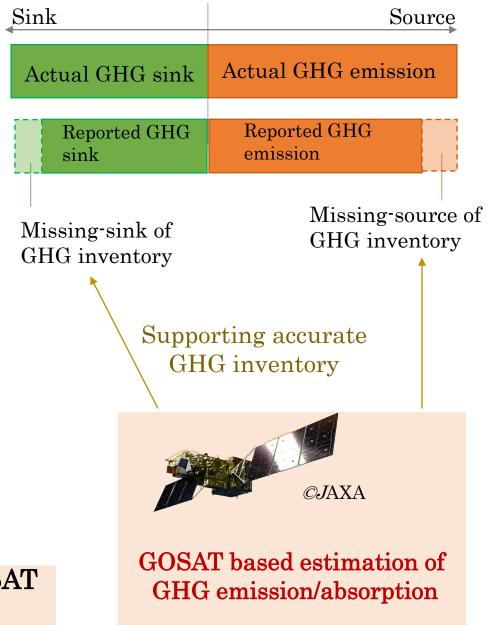
Focus Points on Needs for Satellite Monitoring

1.Missing-source and missing-sink There has the difference between actual GHG emission/sink and reported emission/sink due <u>to</u> <u>the data quality of national statistics and</u> <u>limitation of the emission factor</u> of the IPCC guideline


2. Difficulties on biennial reports of the GHG inventory

Biennial national publication is hard for many countries, non-Annex I parties in particular, due to (1) human resource limitation, (2) internally long process for completing reports, (3) shortage of budget, etc....

Needs for supporting GHG national inventory by GOSAT based estimation of GHG emission/absorption



Distribution of CO2 Concentration by using the Atmospheric Transport Model in the Whole of Mongolia and Surrounding Ulaanbaatar (Sep, 2017)



/Time: 2017-09-01_00:0

Source : Chuo University. Information And Research Institute Of Meteorology, Hydrology And Environment, Mongolia. Ministry of Environment, Japan.

Unit: ppm (Absolute)

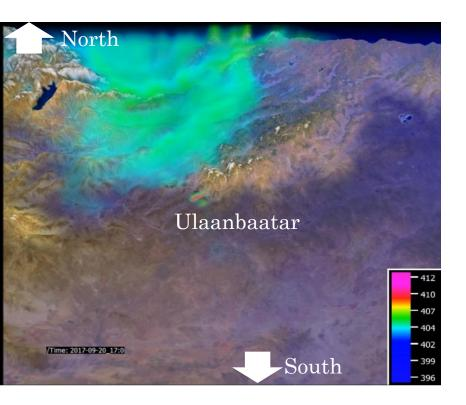
- 412

- 410

Challenges for Satellite Monitoring on GHG in Mongolia

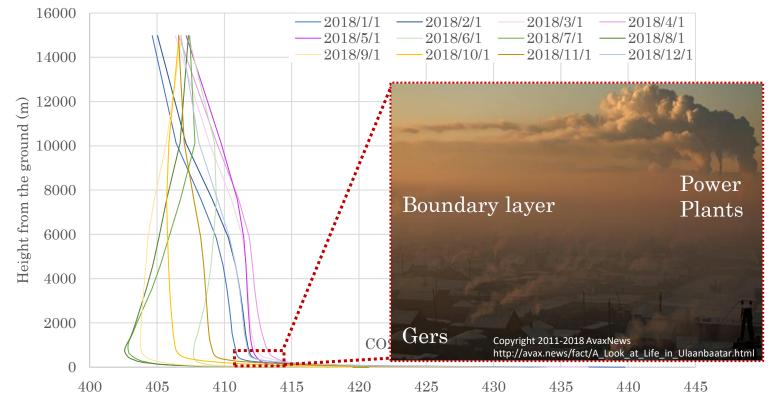
Challenge (1): Highly concentrated GHG flows to Mongolia and Ulaanbaatar city across the national border.

GHG observation becomes hard when the satellite retrieves CO2 emission.



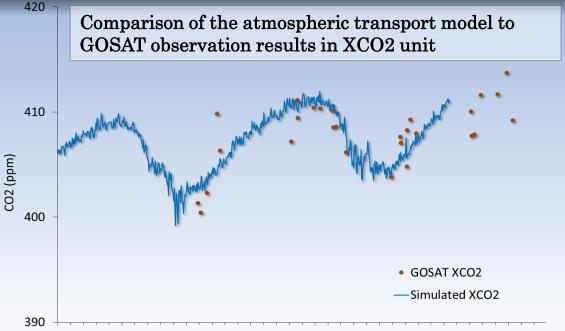
Simulation result of CO2 concentration by transport model in central Mongolia

Challenge (2): GHG emission comes from the ground, which was under the inversion layer in winter. The vertical profile of satellite-based GHG observation is necessary to retrieve. Challenge: (3) Serious air pollution in Ulaanbaatar city disturbs satellite observation of GHG concentration due to the highly concentrated particle matters such as PM2.5.



Monthly averaged vertical CO2 concentration simulated by the atmospheric transport model The condition of the air pollution in Ulaanbaatar city

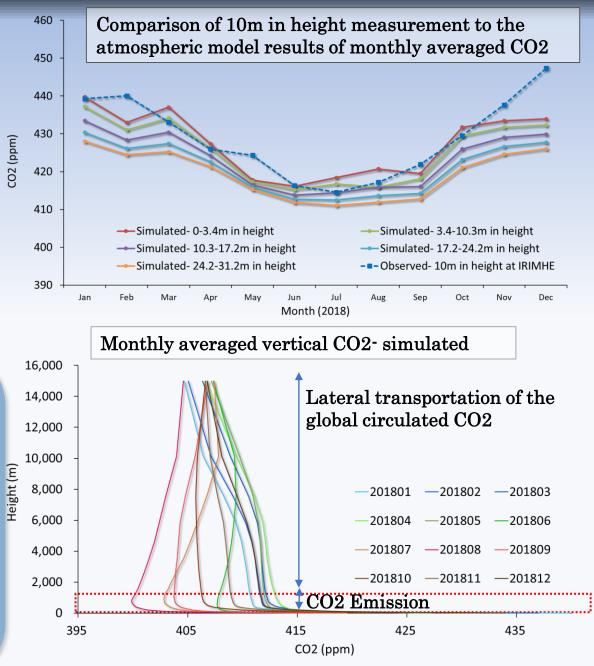
Approach to Three Challenges



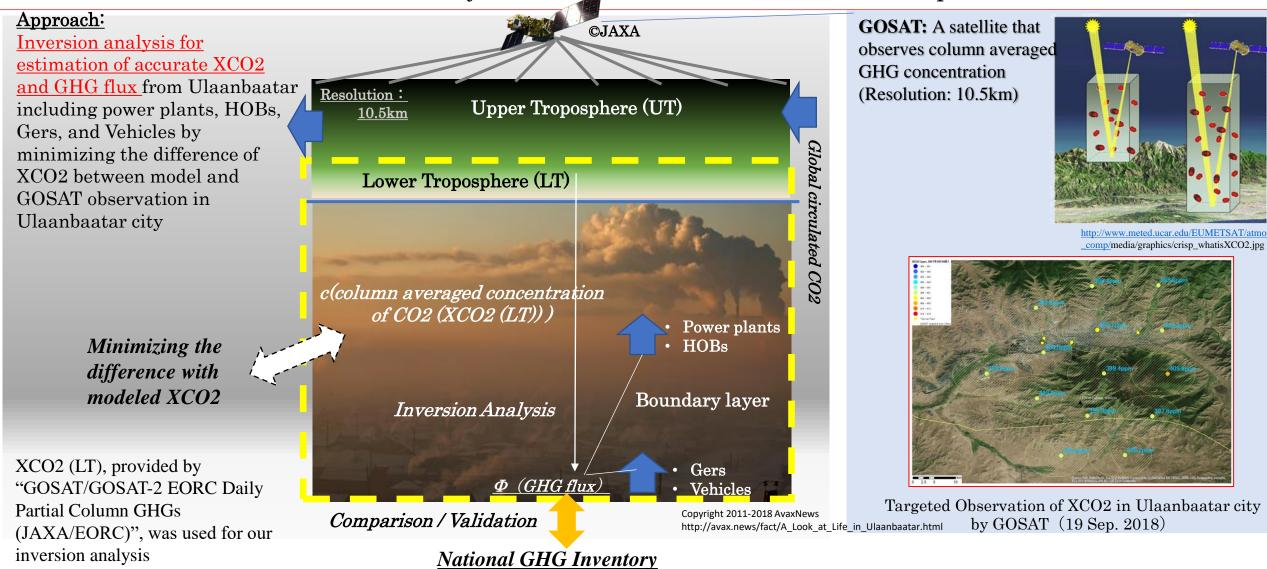
2017/1/1 2017/5/1 2017/8/29 2017/12/27 2018/4/26 2018/8/24 2018/12/22 2019/4/21

Solutions to three challenges

- The atmospheric model was in good agreement with GOSAT observation in XCO2 unit.
- The model was in good agreement with in-situ measurement in the monthly averaged CO2 of 10m height.
- The model can simulate globally-lateral CO2 flows in the upper layer as well as CO2 emission from the ground.
- Current Mongolian policies of forcing briquette use for heating improved air pollution and satellite observations UB city



Inversion Analysis to Estimate GHG Emission/Absorption



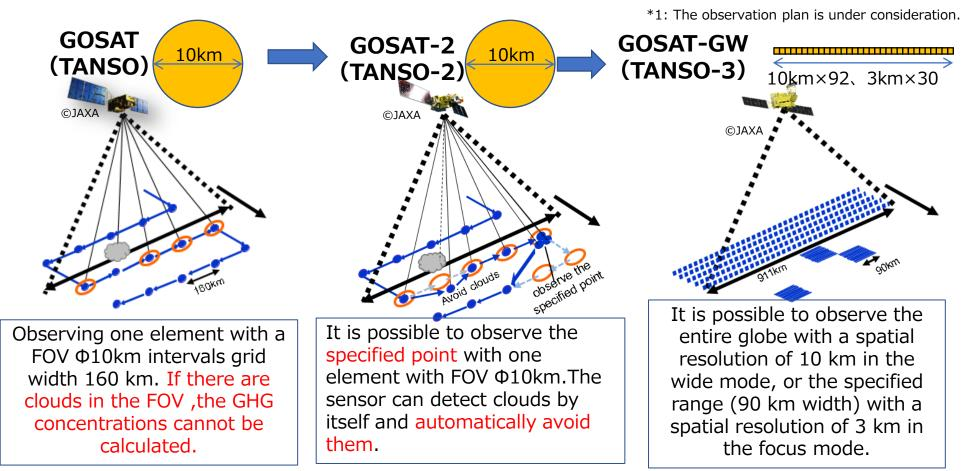
- We co-developed the model to estimate posterior emissions volumes of a GHG emissions inventory by inverse analysis based on the Green Function using GOSAT-series satellite observation results
- Compared with the Mongolian National GHG emissions inventory (estimated by GDP growth rate), we need to continue efforts for LULUCF even more than for anthropogenic emissions.

Approach for estimating National GHG Inventory in Mongolia and Global Stocktake

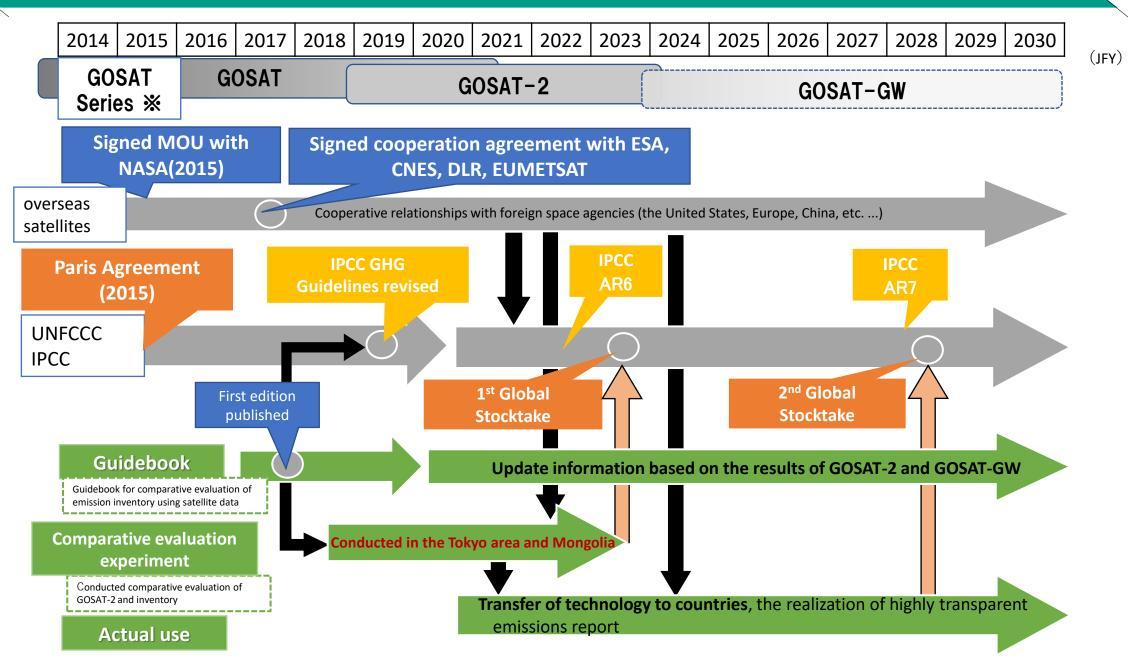
- ■We co-developed the CU model of a GHG emissions inventory using GOSAT series data and need to continue efforts for LULUCF even more than for anthropogenic emissions.
- □ The next Mongolia's emission inventory report would utilize and include this codeveloped emission estimation results using the CU model as reference information.
- □We hope to promote the outcome of this project for the Global Stocktake in Mongolia and other countries under the cooperation of the UNFCCC.
- □After FY2023, those targeted countries can also join with using the data of GOSAT-GW.

Overview of the GOSAT-GW (TANSO-3)

GHG sensor	TANSO-FTS	TANSO-FTS-2	TANSO-3
satellite	GOSAT	GOSAT-2	GOSAT-GW
method	FTS	FTS	grating
Observation gas	CO2, CH4	CO2, CH4, CO	CO2, CH4, <mark>NO2</mark>
Others		Function to automatically avoid clouds and observe	Wide mode, Focus mode*1



Activities for the progress confirmation of climate change measures



1. For the preparation of the UNFCCC BUR

- Develop a standardized methodology on estimating national GHG emissions using satellite data in Mongolia to achieve transparent reporting of emissions
- Contribute to the realization of highly transparent emissions reporting in allowing countries with inadequate inventory data by co-developing/arranging the methodology with the target countries.
- By jointly preparing emissions by satellite observation using the above methodology for countries with insufficient inventory data, participating countries will be able to conduct the demonstration project jointly with the Ministry of the Environment, Japan.
- Those countries can also request the targeting observation of GOSAT and GOSAT-2 (and GOSAT-GW since FY2023) for the focused areas and cities.

2. For Global Stocktake

• This satellite-based methodology enables objective verification of the BURs including missing source and missing sink.

Contact address:

Masataka Watanabe <masawata@tamacc.chou-u.ac.jp>